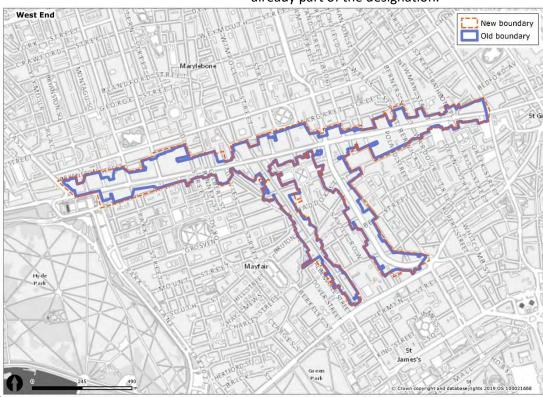
# Appendix 3: Recommended changes to designation boundaries

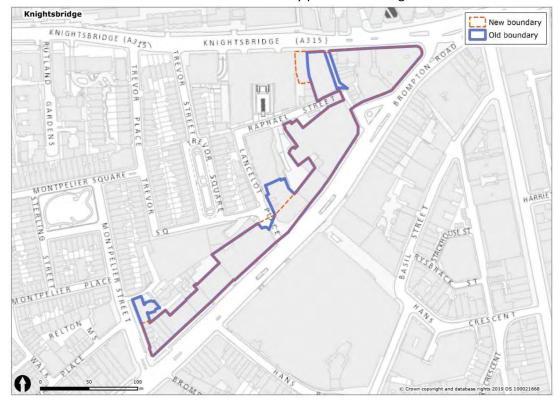
Centre Recommended changes Reason
International Centres

West End Overall boundary review. Fixing existing inaccurate boundaries, including incorporating the full extent of units which were already part of the designation.



Knightsbridge

Overall boundary review.



#### The WERSPA

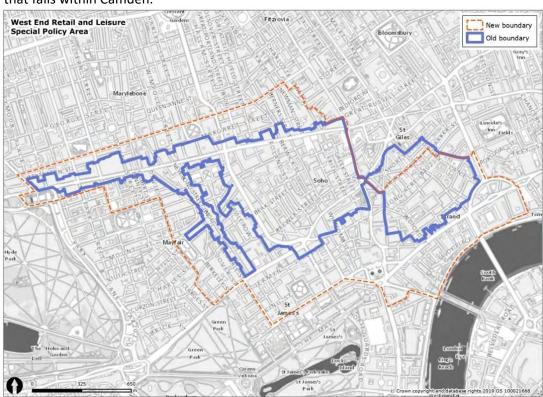
**WERLSPA** 

Extend the boundary to incorporate a wider commercial area.

Remove the portion of the designation that falls within Camden.

To reflect the shift in focus from just retail to the broader leisure and entertainment offer that characterises the West End.

To limit the extent of the designation to Westminster.



#### **CAZ Retail Clusters**

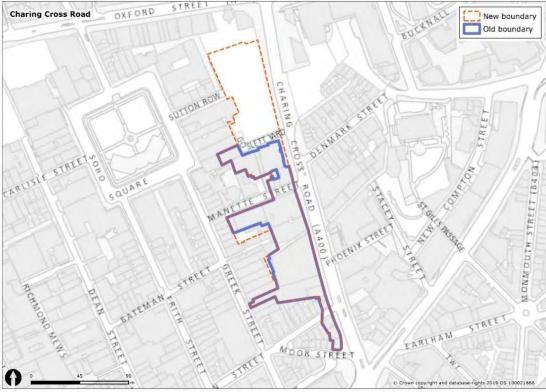
**Charing Cross Road** 

Overall boundary review.

Fixing existing inaccurate boundaries, including incorporating the full extent of units which were already part of the designation.

Include the site bounded by Tottenham Court Road station, Charing Cross Road and Goslett Yard.

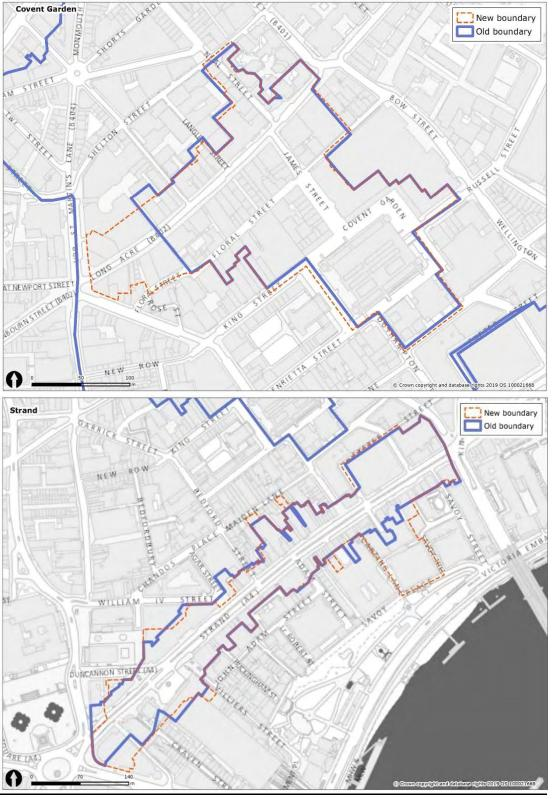
The site will be developed and will host a mixeduse scheme containing retail, offices and a new theatre.



Covent Garden/Strand

N N N N N N N N N N N N N N N N N N N	W drawn copyright and database nights 2027 on 100022000
Overall boundary review.	Fixing existing inaccurate boundaries, including
	incorporating the full extent of units which were
	already part of the designation.
Split the centre into two separate	These two areas are distinct and operate in
designations: one for the Strand, and	different ways.
one for the core of Covent Garden.	
Within the Covent Garden boundary,	These units naturally complete a linear
include the units to the western end of	comparison parade along the Long Acre stretch.
Long Acre towards Upper St. Martin's	
Lane	

Within the Strand boundary, include the This is a prominent use within the centre. Savoy hotel.



Victoria Street

Overall boundary review.

Fixing existing inaccurate boundaries, including incorporating the full extent of units which were already part of the designation.

A number of units that fall within the Victoria Street centre also fall within the consistent to the offer on Victoria Street. Strutton Ground/Artillery Row (Other Shopping Centre within the CAZ) boundary. Include the units on Artillery Row become to Victoria Street and maintain the units located on Strutton Ground as part of the Strutton Ground designation.

The type and function of these units is more

Include the Nova development, Cardinal These new developments have virtually Place, the large Waitrose site on Bressenden Place.

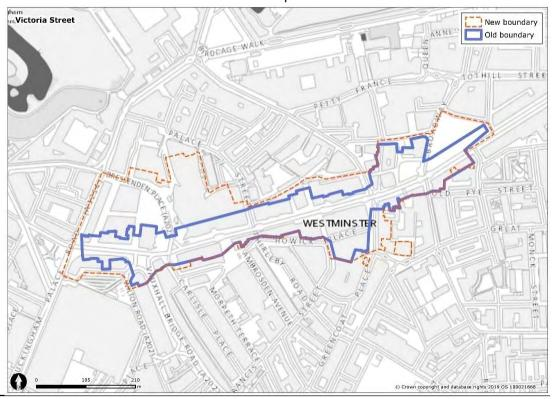
extended the extent of Victoria Street and provide a key retail and leisure function to the

Include Terminus place.

Terminus Place was only partly covered by the designation in the past. The proposed boundary recognises the recent redevelopment of a number of units within this location, including the new Market Hall which provides for an extended leisure function.

Include the New Scotland Yard site.

The site is being redeveloped to provide a mix of uses including retail, office and residential, and a new pedestrian area.



Baker Street (South)

Overall boundary review.

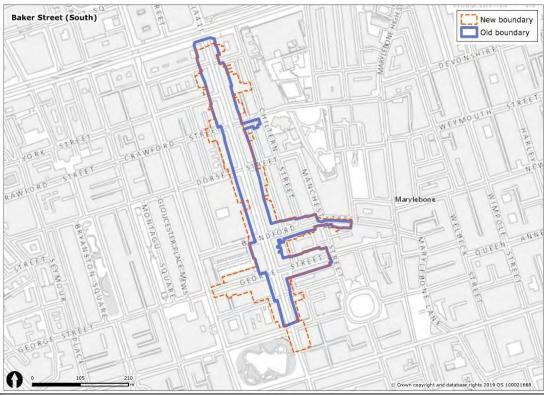
A number of units that fall within the Baker Street (South) centre also fall within the Marylebone Road (CAZ Frontage) centre's boundary. Maintainl the units that face Baker Street as part of Baker Street centre and include the units at the junction with Marylebone Road to the Marylebone Road centre.

The type and function of the units facing Baker Street is more consistent with Baker Street (south).

A number of units that fall within the Baker Street (South) centre also fall within the Chiltern Street/George Street/Blandford Street (Other Shopping Centre within the CAZ) centre's boundary. Include the units in both George Street and Blandford Street to Baker Street (South).

The type and function of these units is more consistent with Baker Street (south).

Include the units on George Street (west These units contribute to the centre's function. of Baker Street) and to the south of the centre on Baker Street.



Edgware Road (South)

Overall boundary review.

Fixing existing inaccurate boundaries, including incorporating the full extent of units which were already part of the designation.

Include the new development between Seymour and Bryanston Street.

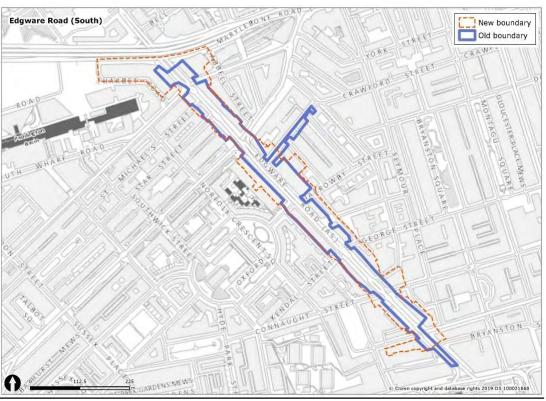
To recognise that the new retail units contribute to the centre's function.

Include the first block on the southeastern side of Upper Berkeley Street.

To recognise that the function of these units is consistent with the offer on Edgware Road.

Remove the units on Crawford Street. with the exception of the retail cluster which looks onto Edgware Road

These units do not make up a continuous frontage, present a significant level of vacancy and the development pipeline for the area suggests the function of this frontage will shrink



Marylebone Road

Overall boundary review.

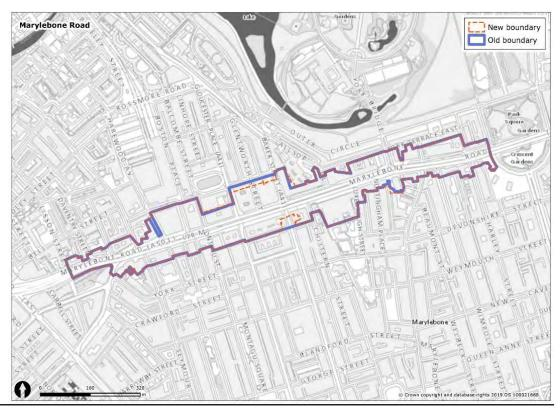
Fixing existing inaccurate boundaries, including incorporating the full extent of units which were already part of the designation.

A number of units that fall within the the Baker Street (CAZ Frontage) centre's offer on Baker Street (South). boundary. Maintain the units that face Baker Street as part of Baker Street and include the units at the junction with Marylebone Road to the Marylebone Road centre.

It is considered that the type and function of the Marylebone Road centre also fall within units on Baker Street is more consisten to the

A number of units that fall within the the Baker Street/Melcombe Street (Local Shopping Centre) centre's boundary. Maintain the units on Baker Street between Marylebone Road and Melcombe Street as part of Baker Street (South) and maintain the units on Melcombe Street and Baker Street located between Melcombe Street and Park Road as part of the Baker Street/Melcombe Street centre.

It is considered that the type and function of the Marylebone Road centre also fall within units on both streets is better reflected by the revised designation.



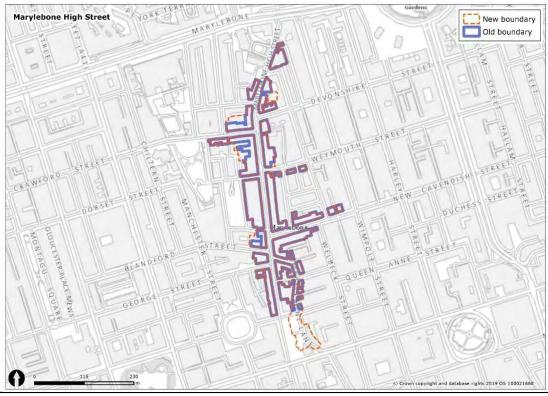
Marylebone High Street

Overall boundary review.

Fixing existing inaccurate boundaries, including incorporating the full extent of units which were already part of the designation.

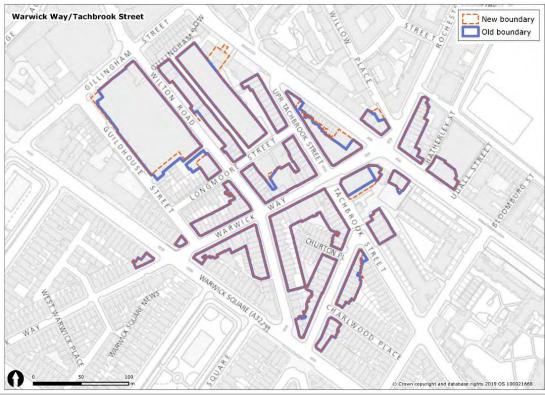
Lane (between Wigmore Street and Marylebone High Street).

Include the southern end of Marylebone The function of this area is largely made up of restaurants and cafés and is consistent to the adjoining portion of the centre.



Warwick Way/Tachbrook Street

Overall boundary review.



## Other Shopping Centres Within the CAZ

**Piccadilly** 

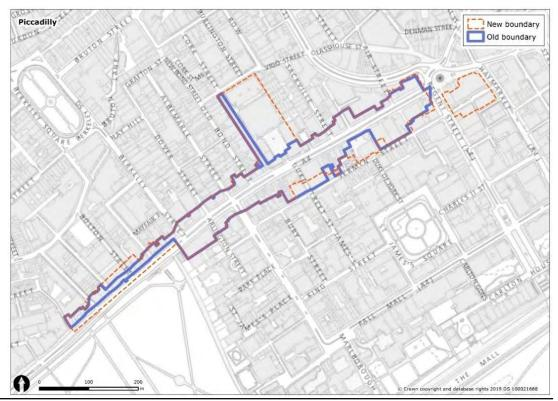
Overall boundary review.

Fixing existing inaccurate boundaries, including incorporating the full extent of units which were already part of the designation.

A number of units currently fall both within Jermyn Street (Other Shopping Centre within the CAZ) and Piccadilly (Other Shopping Centre within the CAZ). Include all the units between Regent's Street and Haymarket Street as part of Piccadilly (Other Shopping Centre within the CAZ) as well as 203-209 and 207-209 Piccadilly Street (currently occupied by Waterstones and Natwest). Include 18-27 Jermyn Street and 34 Jermyn Street (currently occupied by Hawes&Curtis) as part of Jermyn Street (Other Shopping Centre within the CAZ).

It is considered that the type and function of the units on both streets is better reflected by the revised designation.

Include the site comprising the Piccadilly To recognise that the function of these units is Market and St. James's Piccadilly consistent with the offer on Piccadilly.



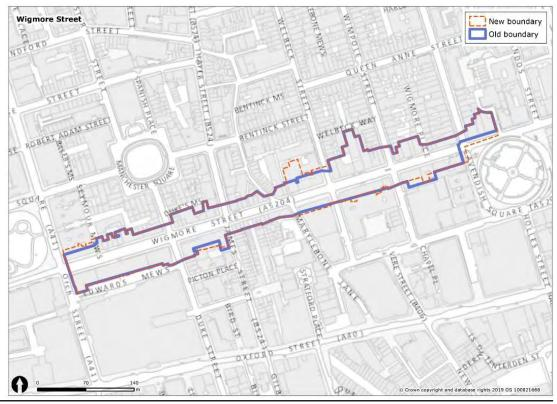
Charlotte Street/Fitzrovia

Remove designation.

The centre contains limited A1 retail provision and is rather focused on offices along Newman Street and on restaurants and cafés around Rathbone Street. These functions are more compatible with the function of the WERLSPA designation which already covers the area. It is considered that a town centre designation is not required to support the function and vitality of

Wigmore Street

Overall boundary review.



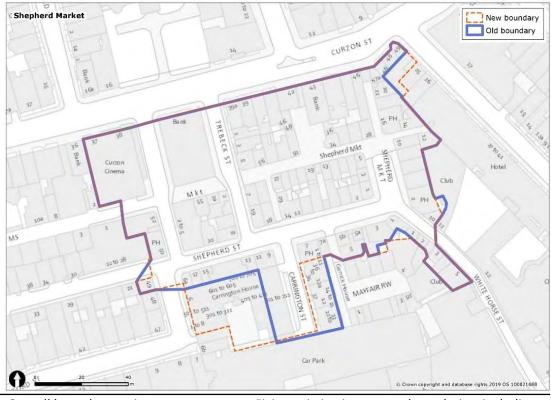
**Sheperd Market** 

Overall boundary review.

Fixing existing inaccurate boundaries, including incorporating the full extent of units which were already part of the designation.

Remove the residential block on Carrington Street from the designation.

This building does not have active frontages nor its design suggests the ground floor units could be converted into commercial use.



South Audley/Mount Street

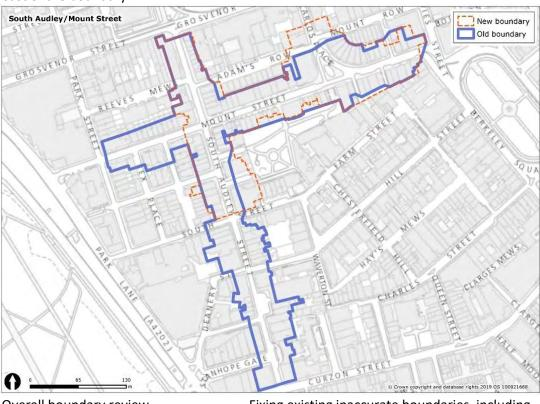
Overall boundary review.

Remove the residential units to the west and south of the centre.

These buildings do not have active frontages nor their design suggests the ground floor units could be converted into commercial use.

Include two art galleries and a hairdresser on Carlos Place, to the north already covered by the designation. east of the boundary.

These uses are consistent with adjoining units



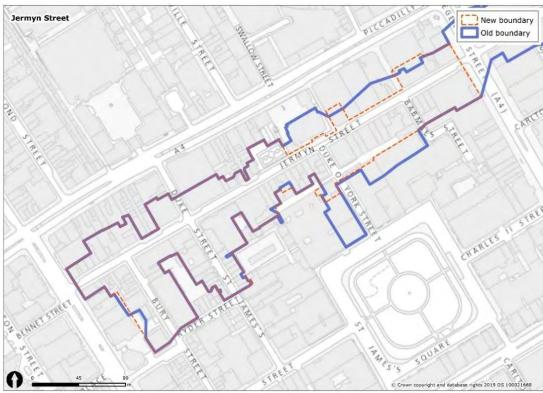
Jermyn Street

Overall boundary review.

Fixing existing inaccurate boundaries, including incorporating the full extent of units which were already part of the designation.

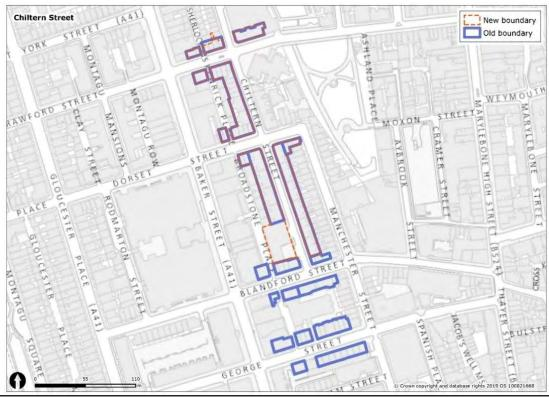
A number of units currently fall both within Jermyn Street (Other Shopping Centre within the CAZ) and Piccadilly (Other Shopping Centre within the CAZ). Include all the units between Regent's Street and Haymarket Street as part of Piccadilly (Other Shopping Centre within the CAZ) as well as 203-209 and 207-209 Piccadilly Street (currently occupied by Waterstones and Natwest). Include 18-27 Jermyn Street and 34 Jermyn Street (currently occupied by Hawes&Curtis) as part of Jermyn Street (Other Shopping Centre within the CAZ).

It is considered that the type and function of the units on both streets is better reflected by the revised designation.



Chiltern Street/George Street/Blandford Street

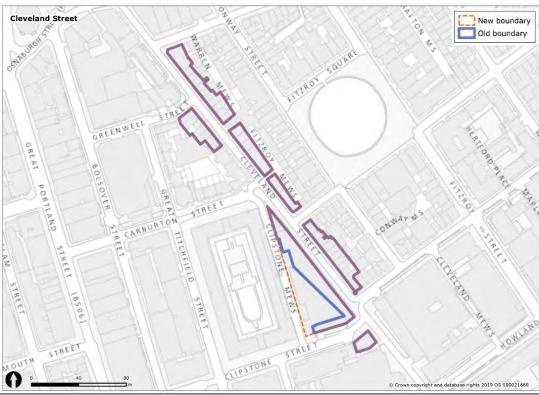
	© Crown copyright and database rights 2019 05 100021668
Overall boundary review.	Fixing existing inaccurate boundaries, including incorporating the full extent of units which were already part of the designation.
A number of units are covered by both the Baker Street (South) and Chiltern Street/George Street/Blandford Street designation. Include the units on both George Street and Blandford Street to Baker Street (South).	It is considered that the type and function of the units on both streets is more consistent to the offer on Baker Street (South).
Change the name of the centre is changed to 'Chiltern Street' only.	To reflect the boundary changes.
Include 1 Chiltern Street (Chiltern Firehouse Hotel) in the designation.	This is a town centre use which complements the existing offer.



**Cleveland Street** 

Include the site bounded by Clipston Street, Clipston Mews and Cleveland Street.

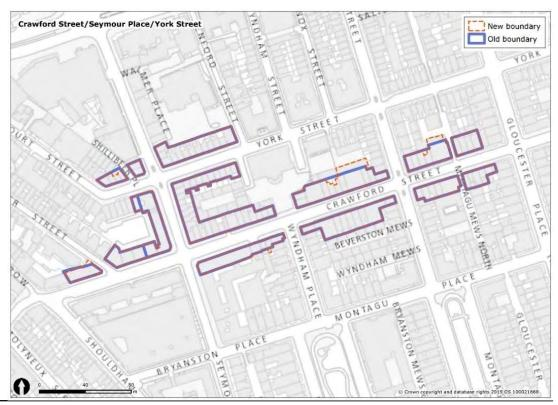
The site is being redeloped with a mixed-use scheme containing retail, offices, leisure and community uses.



Crawford Street/Seymour Place/York Street

Overall boundary review.

Fixing existing inaccurate boundaries, including incorporating the full extent of units which were already part of the designation.



**Great Titchfield Street** 

(no change)

**New Cavendish Street** 

(no change)

**New Quebec Street** 

Include 20-22 Quebec Street (currently occupied by a dentist and a café).

These units are occupied by town centre uses which are a functional part of the centre.



Seymour Place

Overall boundary review.



**Lupus Street** 

(no change)

**Moreton Street** 

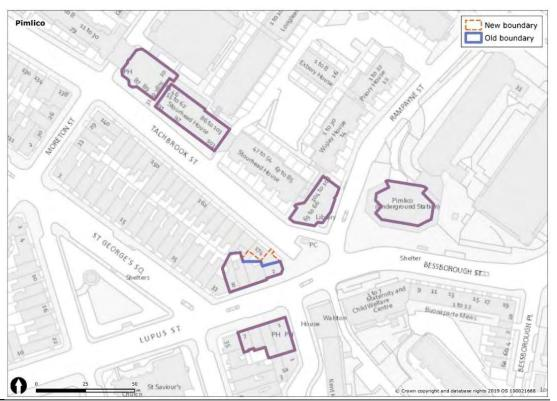
Incorporate 35 Moreton Street to the designation.

Nos. 35-37 are in occupation by the same shop and are a functional part of the centre.



**Pimlico** 

Overall boundary review.

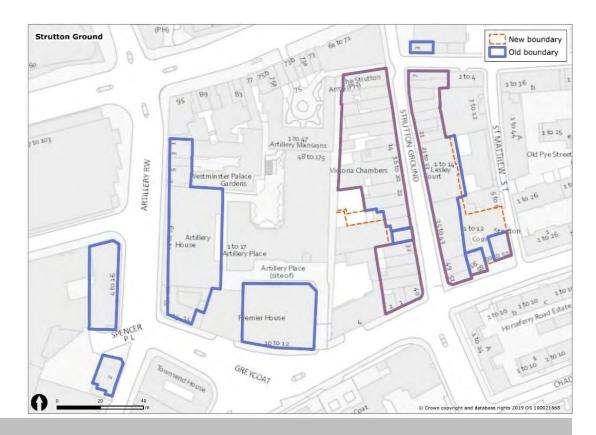


Strutton Ground/Artillery Row Overall boundary review.

A number of units that fall within Victoria Street (CAZ Frontage) also fall within the Strutton Ground/Artillery Row (Other Shopping Centre within the CAZ) boundary. Include the units on Artillery Row to Victoria Street while maintain the units located on Strutton Ground as part of Strutton Ground.

Fixing existing inaccurate boundaries, including incorporating the full extent of units which were already part of the designation.

The type and function of these units is more consistent to the offer on Victoria Street.

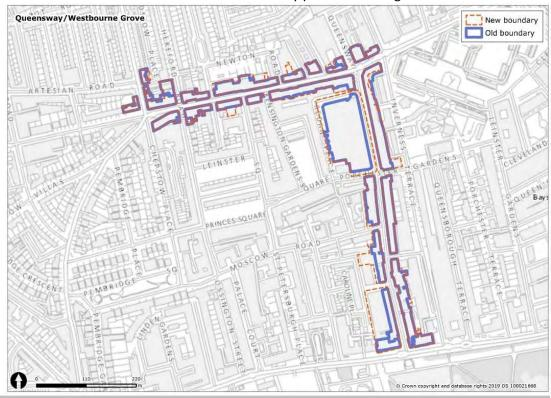


# **Major Shopping Centres**

Queensway/Westbourne Grove

Overall boundary review.

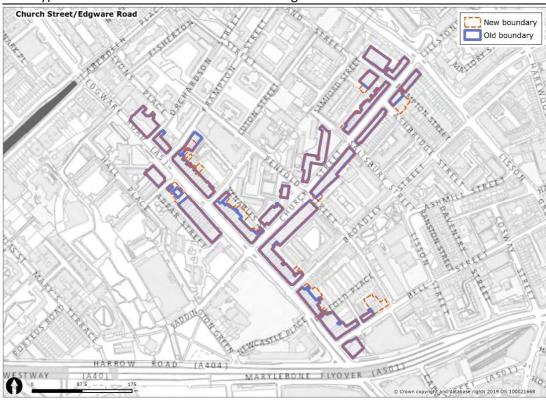
Fixing existing inaccurate boundaries, including incorporating the full extent of units which were already part of the designation.



## **District Shopping Centres**

Church Street/Edgware Road Overall boundary review.

Incorporate the 67 Lisson Street (Lisson This is a town centre use that complements the Gallery) to the south of the centre. existing offer.



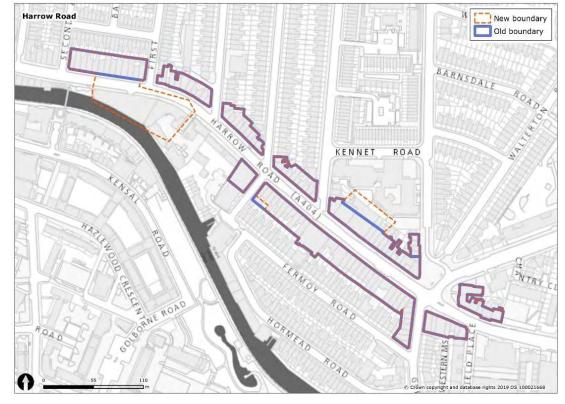
Harrow Road

Overall boundary review.

Fixing existing inaccurate boundaries, including incorporating the full extent of units which were already part of the designation.

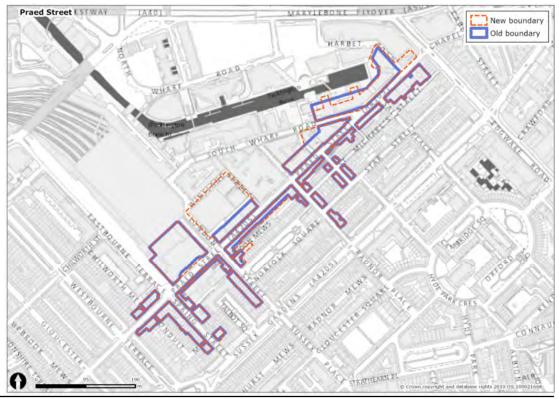
Incorporate the new development at the south-western edge of Harrow

The new development includes a pharmacy, an NHS centre and an art gallery at ground floor



Praed Street	Overall boundary review.	Fixing existing inaccurate boundaries, including
		incorporating the full extent of units which were
		already part of the designation.
	Include the A1 unit at 10 Praed Street	This unit is part of the Praed Street frontage and
	(hairdresser) at the eastern end of	is not currently included in neither Praed Street
	Praed Street.	or Edgware Road (South).

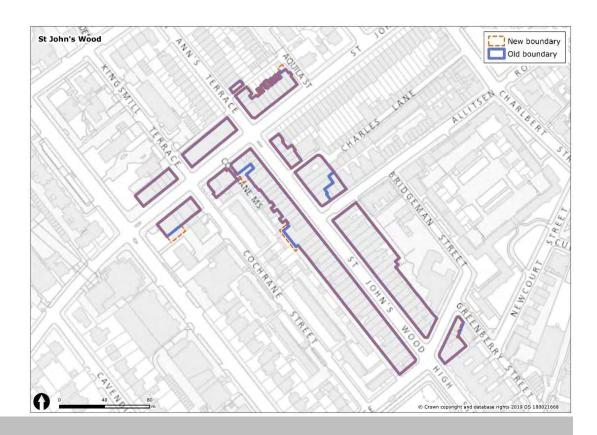
Include the new Paddington Square site. The site is being developed with a mixed-use scheme which will provide a series of new retail units at ground floor level and a new public



St John's Wood

Overall boundary review.

Fixing existing inaccurate boundaries, including incorporating the full extent of units which were already part of the designation.



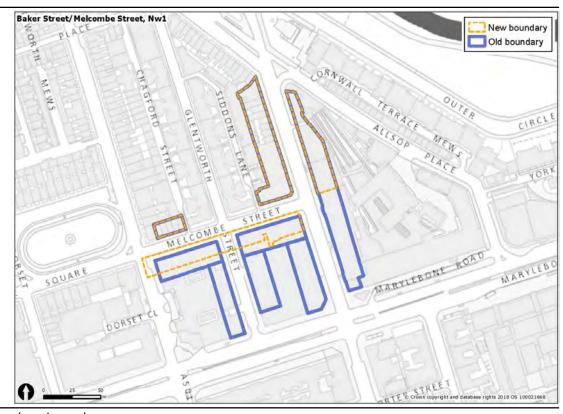
## **Local Shopping Centres**

Abbey Road/Boundary Road

(no change)

Baker Street/Melcombe Street A number of units that fall within the Marylebone Road centre also fall within the Baker Street/Melcombe Street (Local Shopping Centre) centre's boundary. Maintain the units on Baker Street between Marylebone Road and Melcombe Street as part of Baker Street (South) and maintain the units on Melcombe Street and Baker Street located between Melcombe Street and Park Road as part of the Baker Street/Melcombe Street centre.

A number of units that fall within the Marylebone Road centre also fall within units on both streets is better reflected by the the Baker Street/Melcombe Street revised designation.



Blenheim Terrace	(no change)
Chalbert Street	(no change)
Clifton Road	(no change)
Connaught Street	(no change)
Craven Road/Craven Terrace	(no change)
Ebury Bridge Road	(no change)
Elizabeth Street	(no change)
Fernhead Road	(no change)
Formosa Street	(no change)
Harrow Road (East)	(no change)
Harrow Road/Bourne Terrace	(no change)
Kilburn Lane	(no change)
Kilburn Park Road	(no change)
Lauderdale Road/Castellain	(no change)
Road	
Ledbury Road	(no change)
Leinster Terrace	(no change)
Lisson Grove	(no change)
Maida Vale	(no change)
Moscow Road	(no change)
Motcombe Street	(no change)
Nugent Terrace	(no change)

Pimlico Road	(no change)
Porchester Road	(no change)
Shirland Road Junction	(no change)
Shirland Road/Chippenham	(no change)
Road	
Westbourne Park Road	(no change)