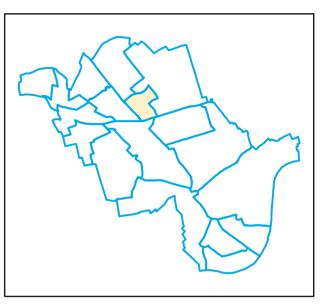




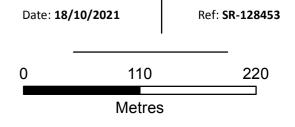
## **Church Street Ward**



Key



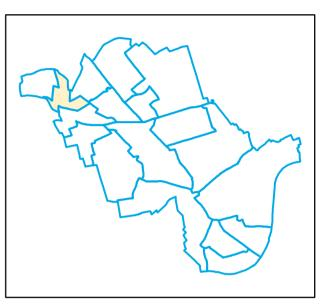
Ward Boundary effective from May 2022







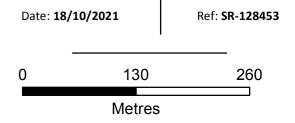
## Harrow Road Ward

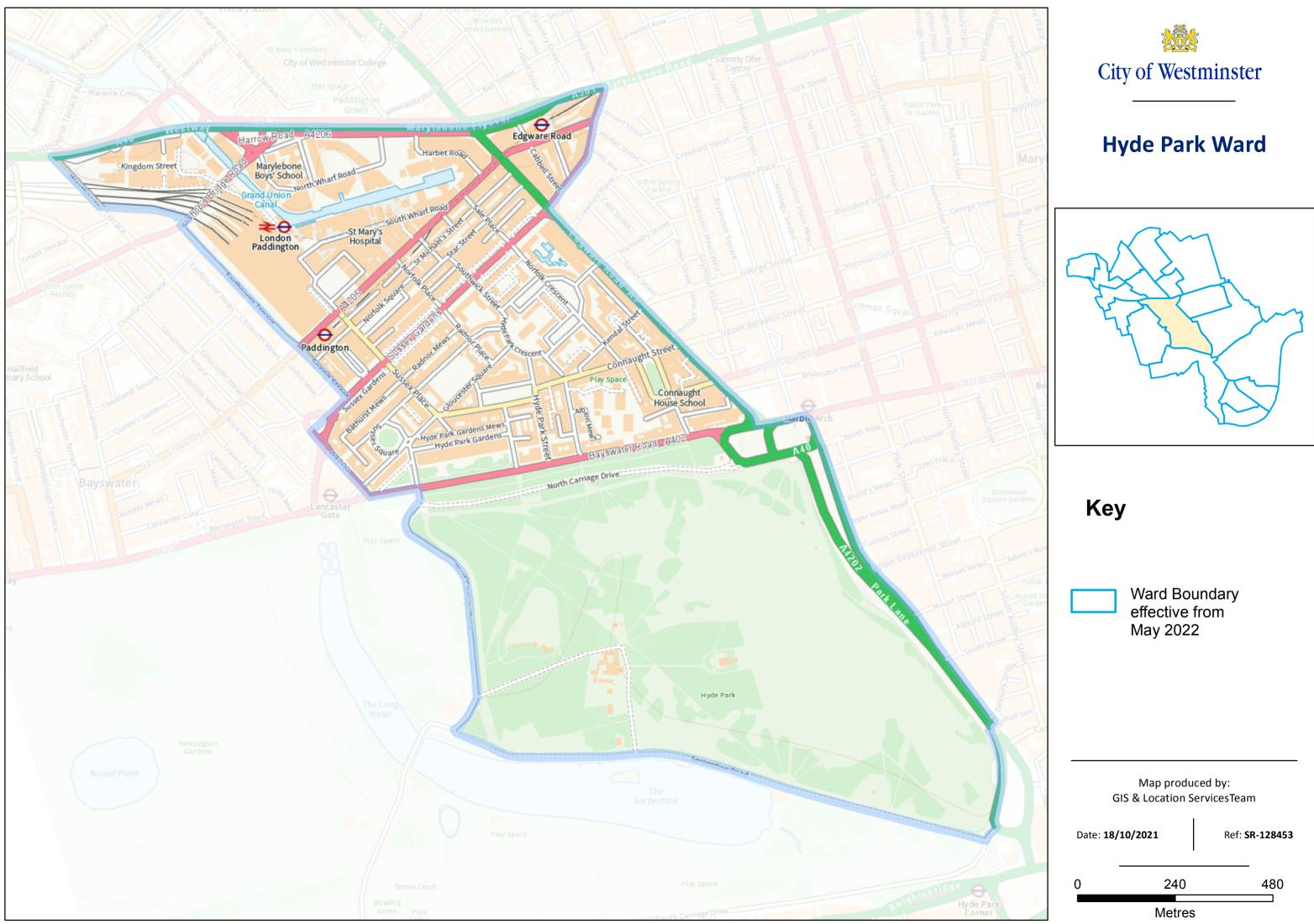


Key

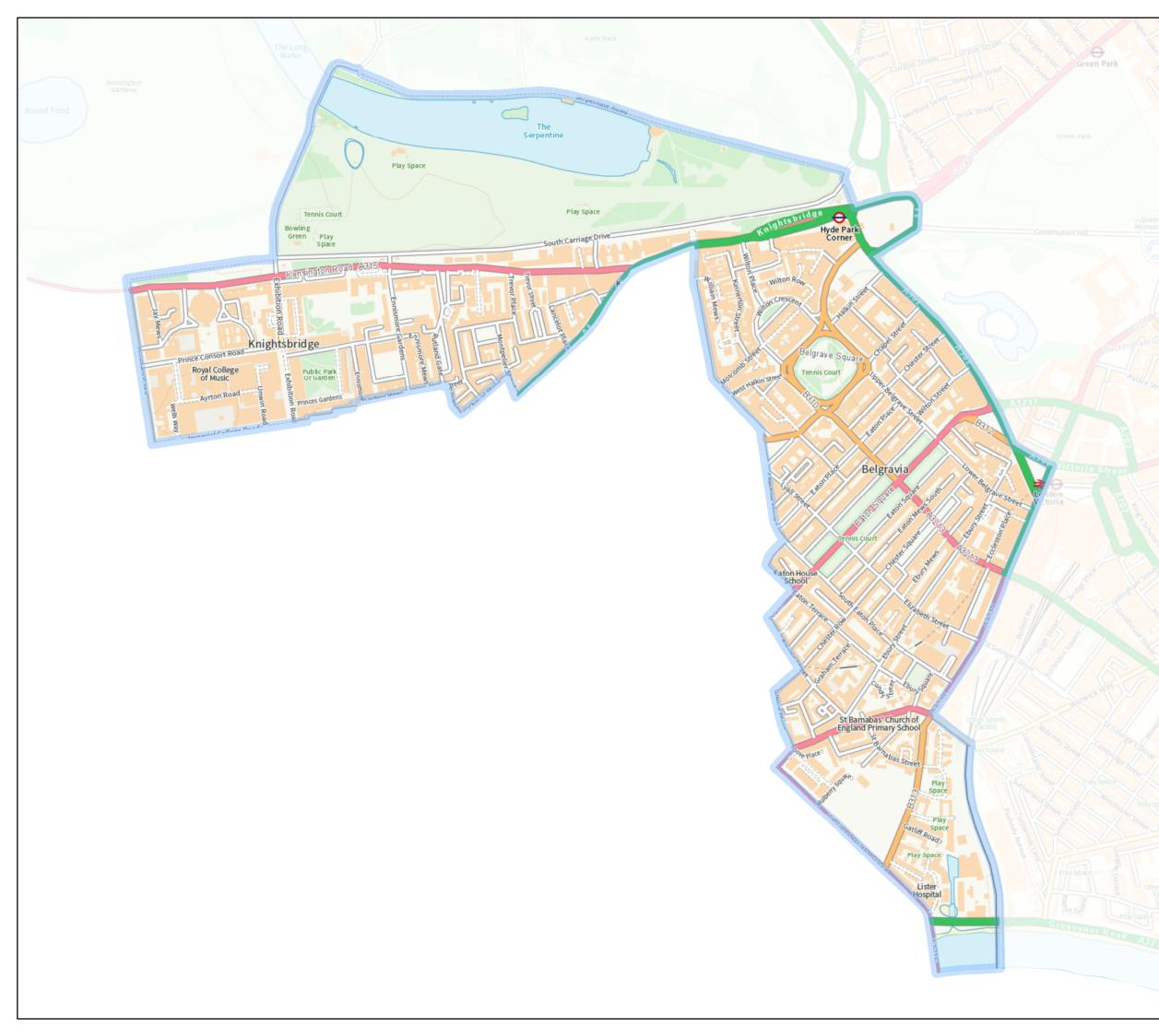


Ward Boundary effective from May 2022



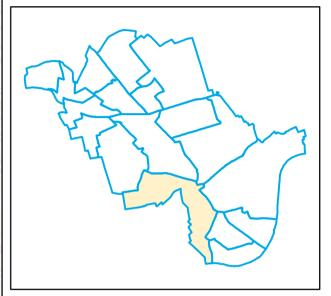








# Knightsbridge & Belgravia Ward



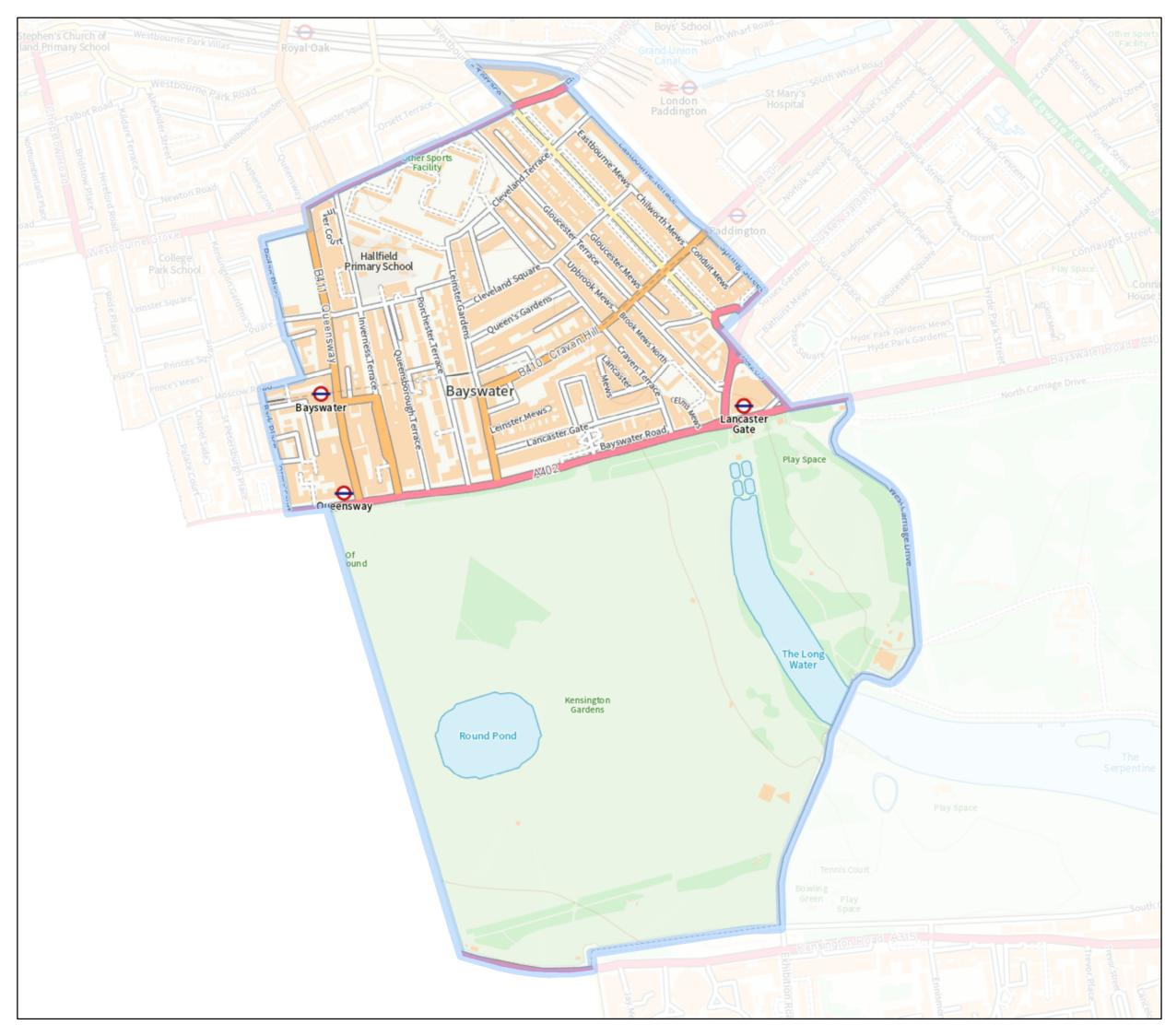
Key



Ward Boundary effective from May 2022

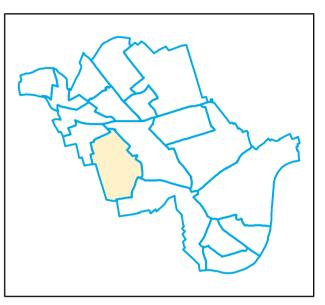
Map produced by: GIS & Location ServicesTeam

Date: 18/10/2021 Ref: SR-128453
0 287.5 575
Metres





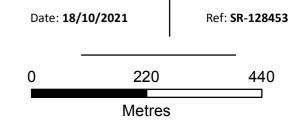
### Lancaster Gate Ward

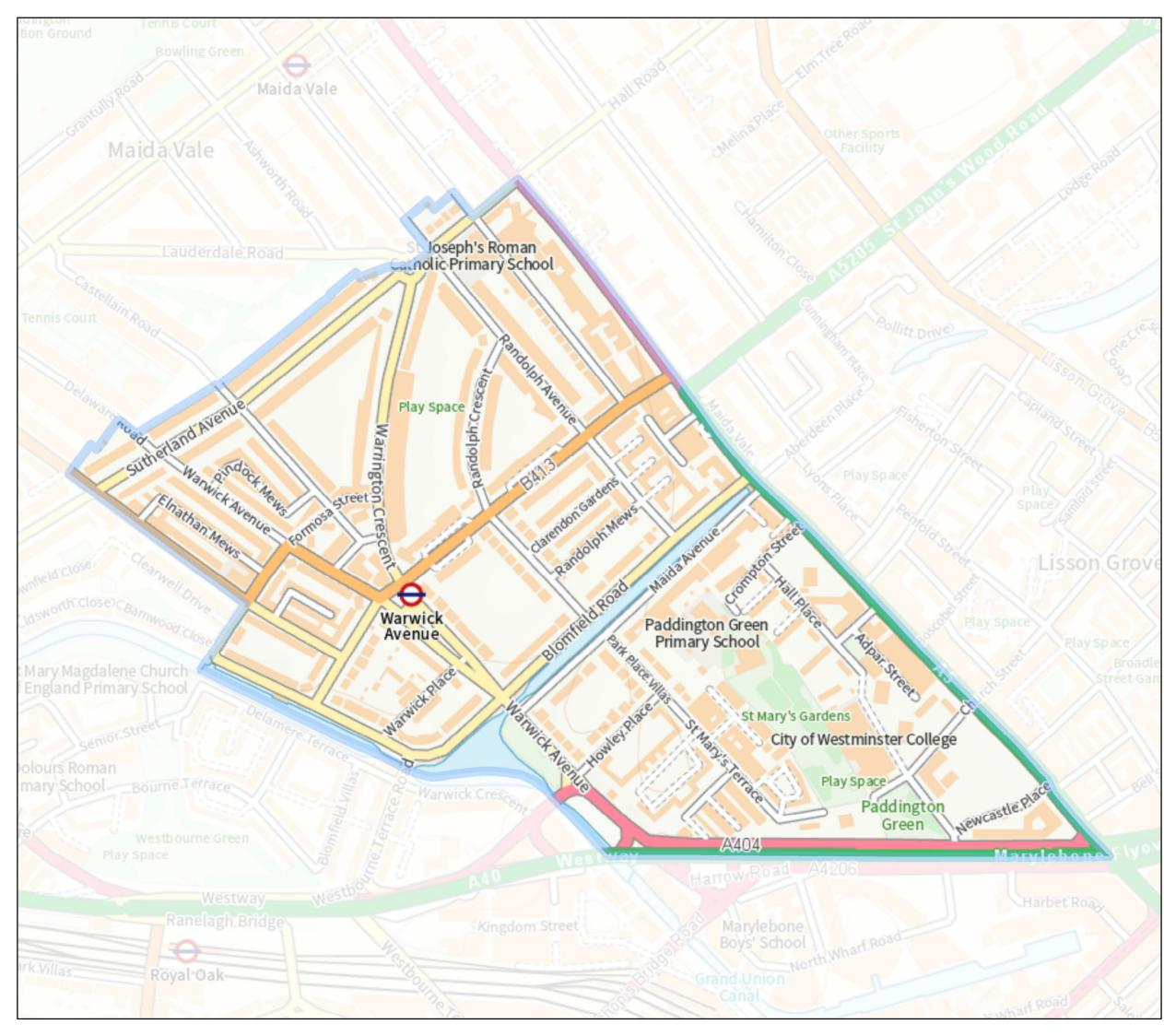






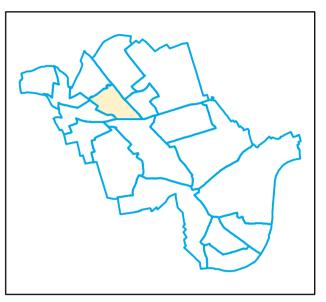
Ward Boundary effective from May 2022







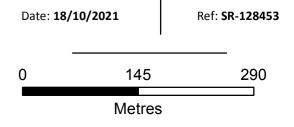
## **Little Venice Ward**

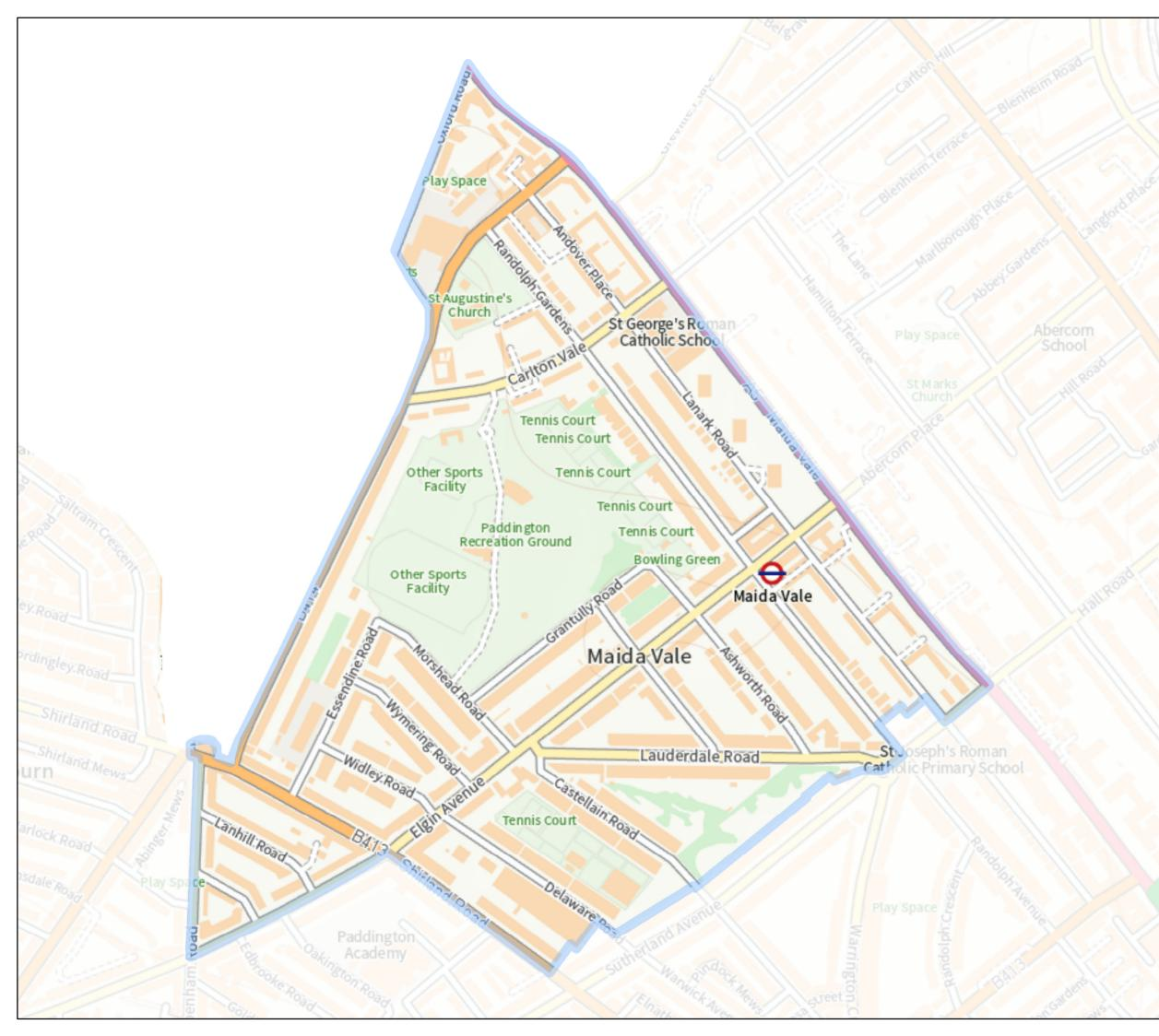


Key



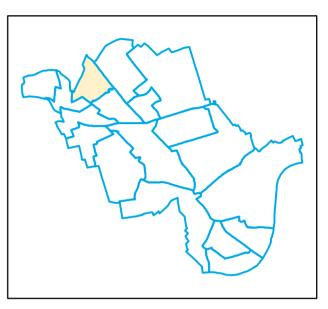
Ward Boundary effective from May 2022







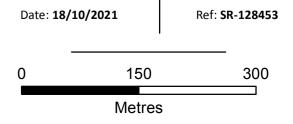
## Maida Vale Ward

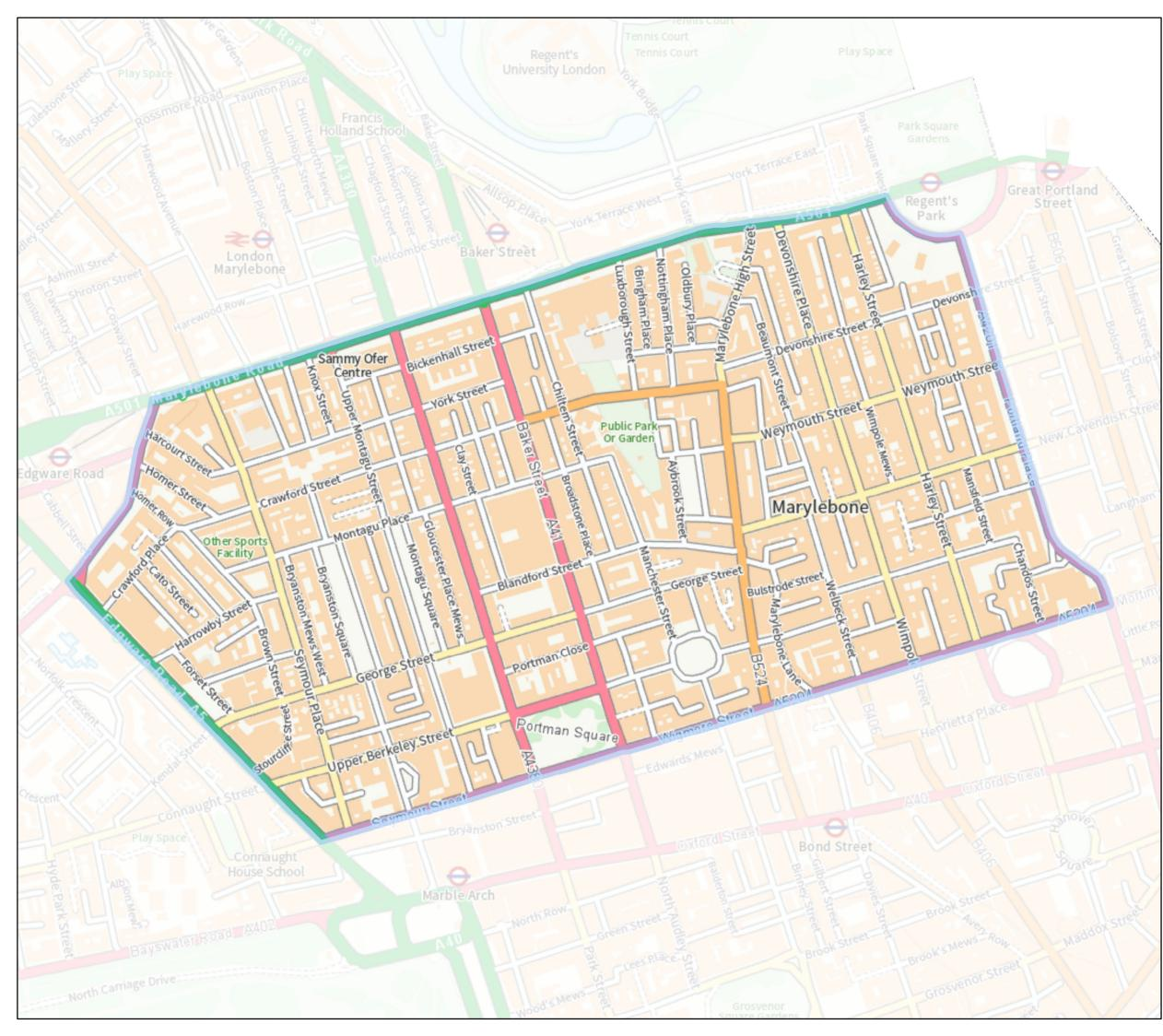


Key



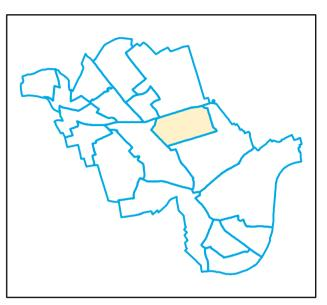
Ward Boundary effective from May 2022







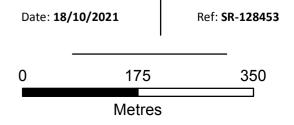
## Marylebone Ward

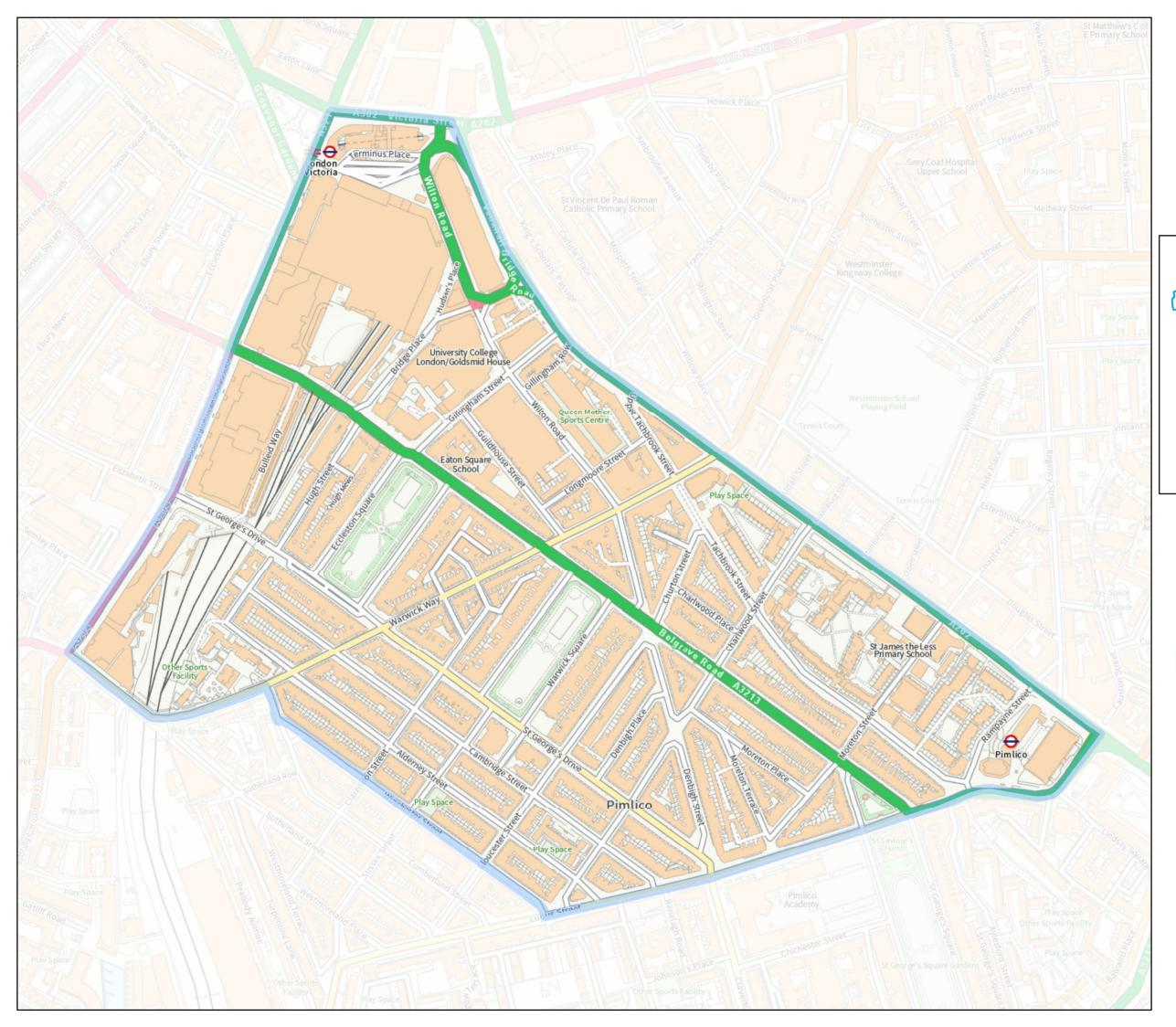


Key



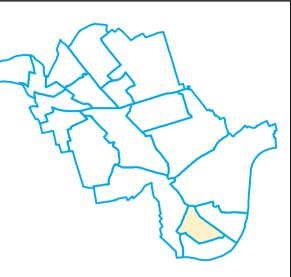
Ward Boundary effective from May 2022







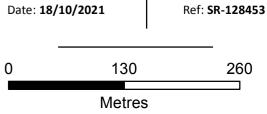
# **Pimlico North Ward**

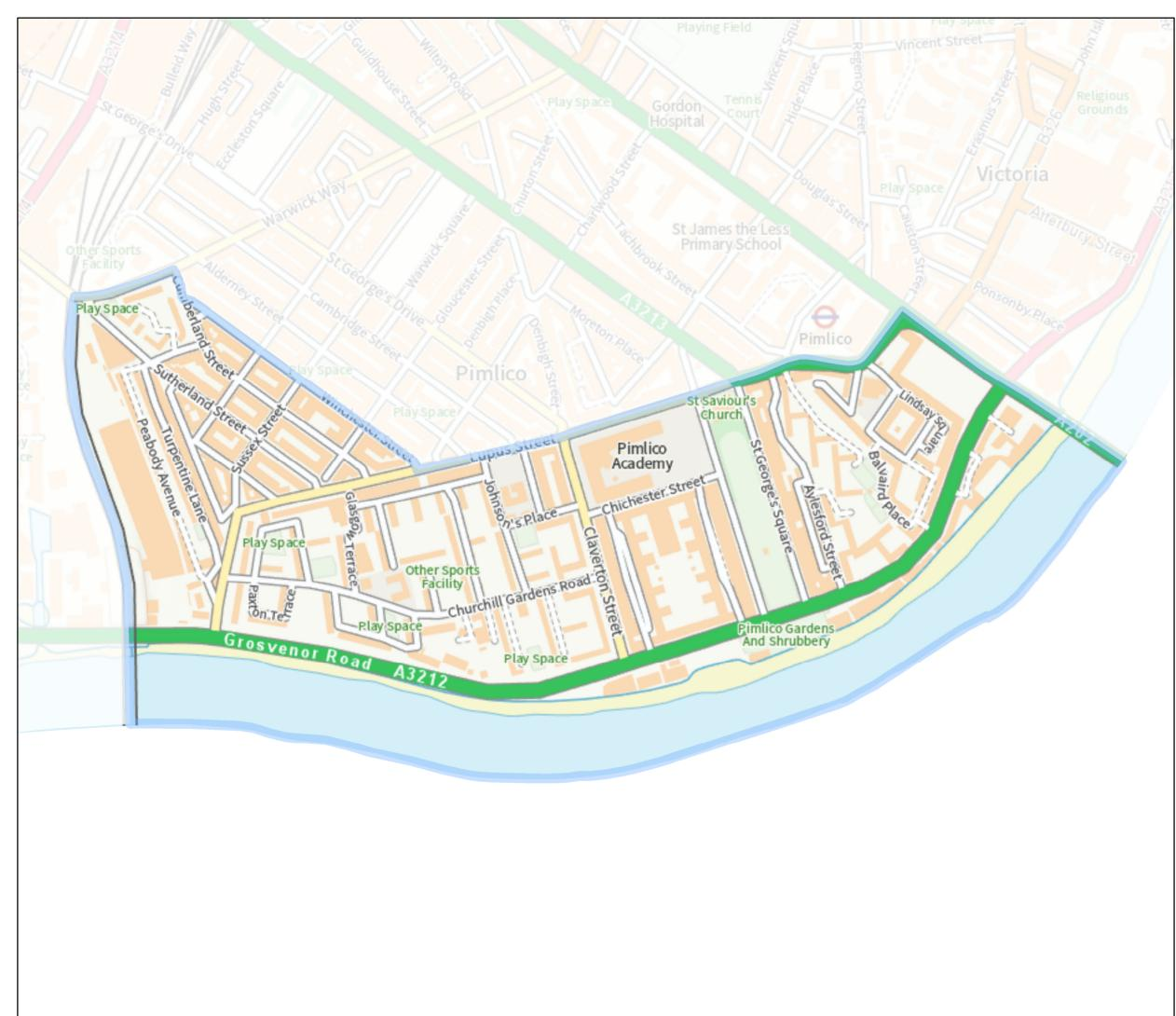


Key



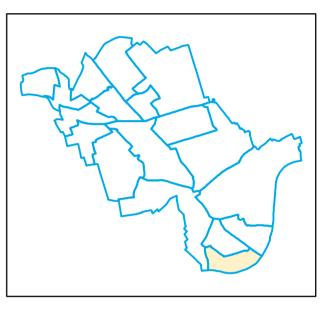
Ward Boundary effective from May 2022







## **Pimlico South Ward**



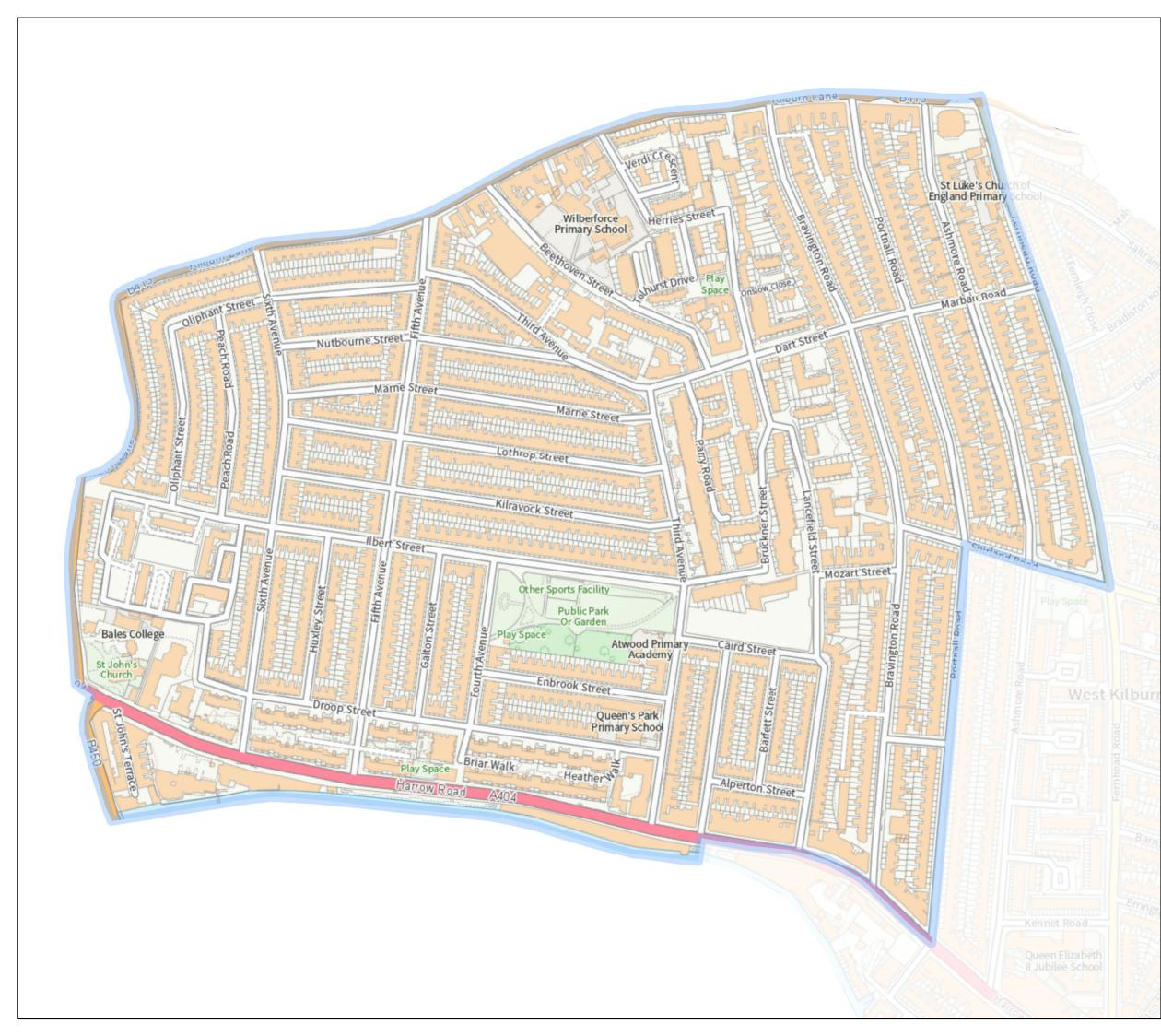
Key



Ward Boundary effective from May 2022

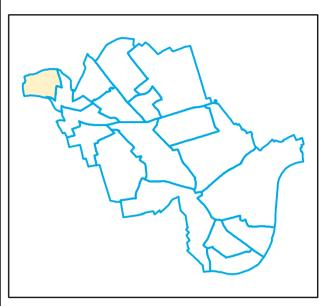
Map produced by: GIS & Location ServicesTeam

Date: 18/10/2021 Ref: SR-128453





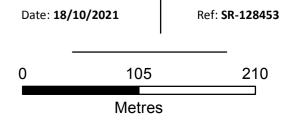
## **Queen's Park Ward**

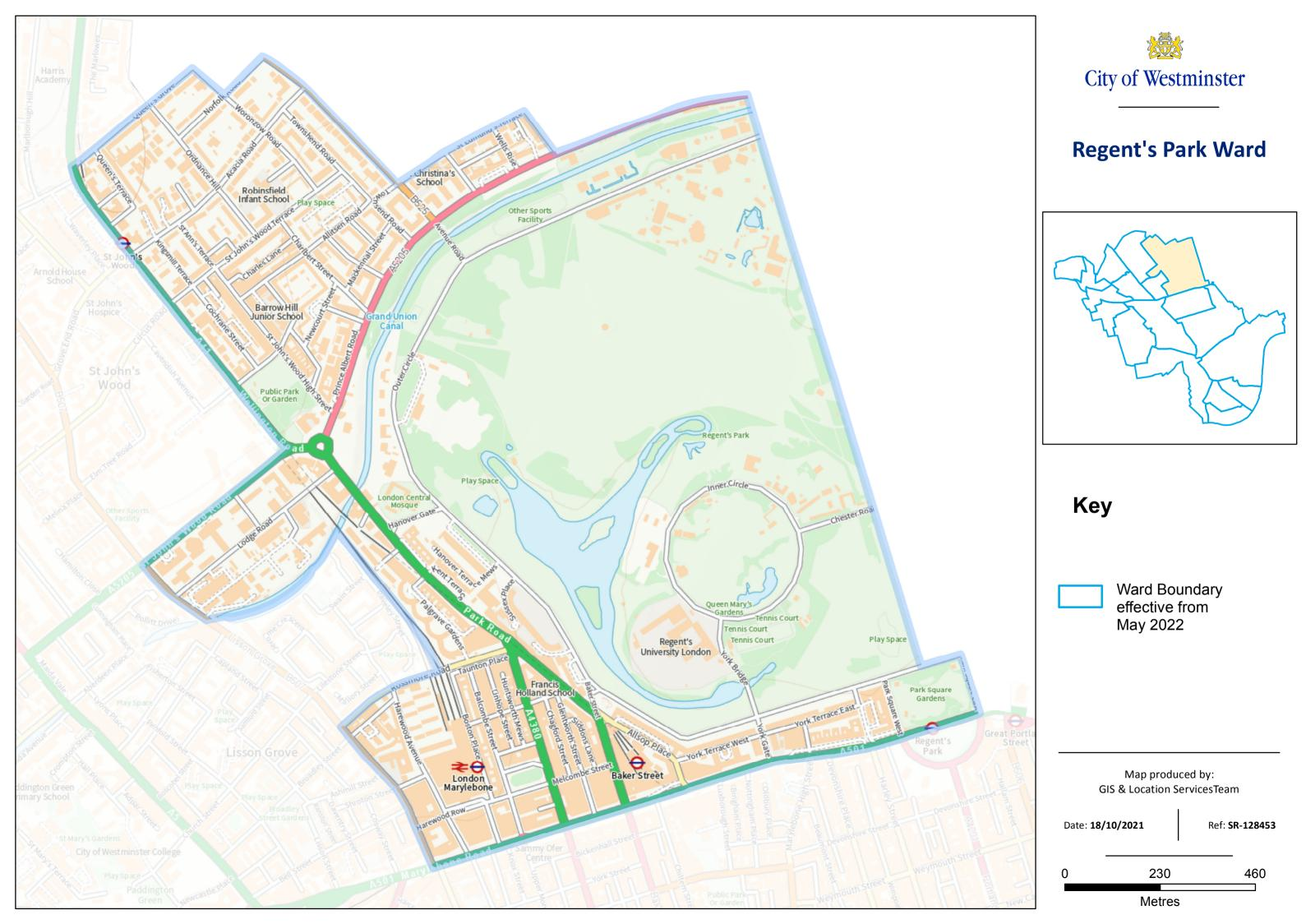


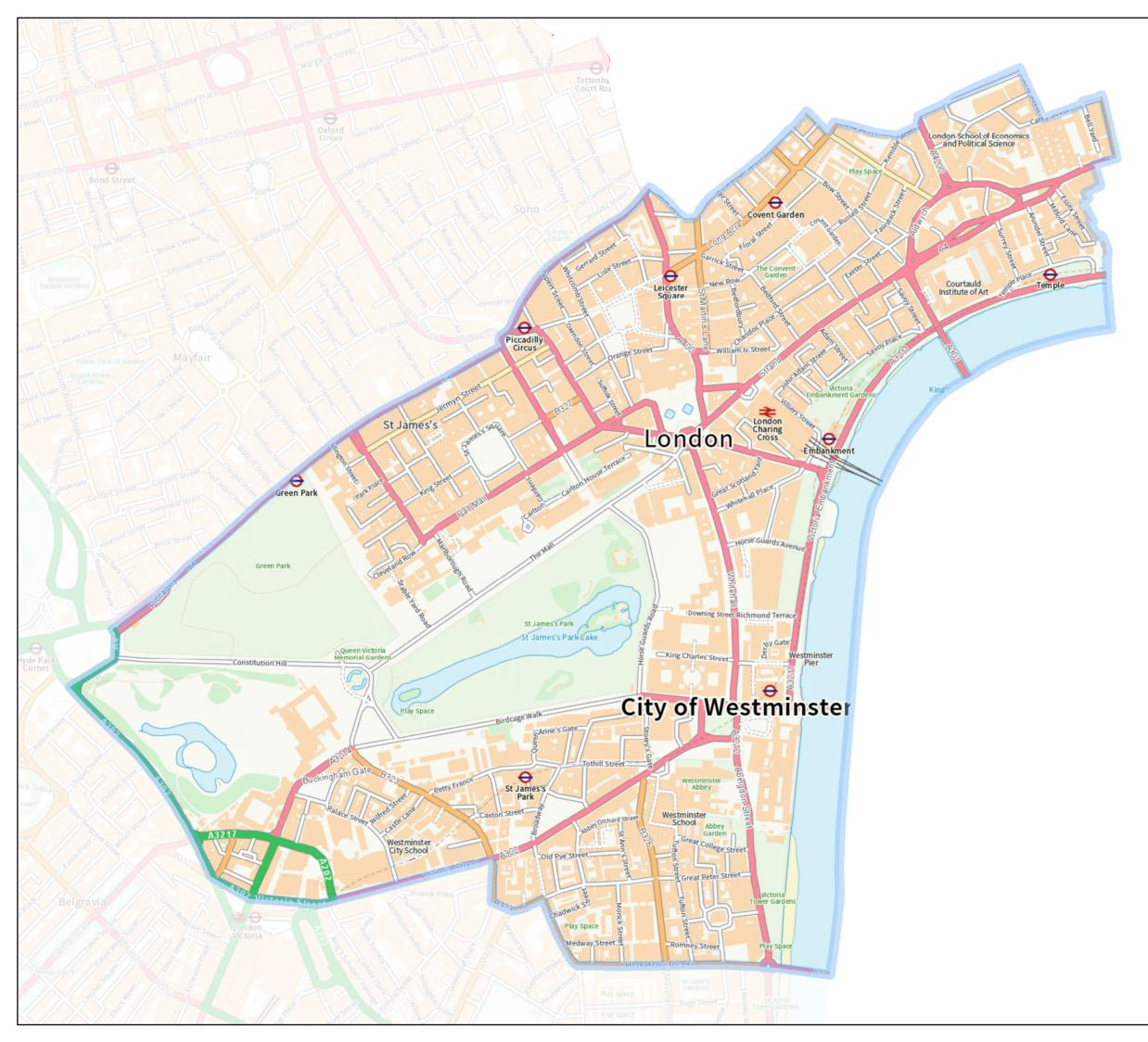


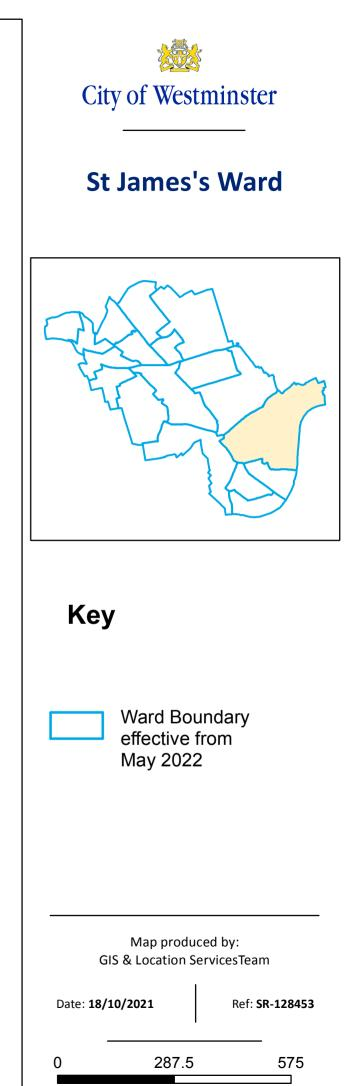


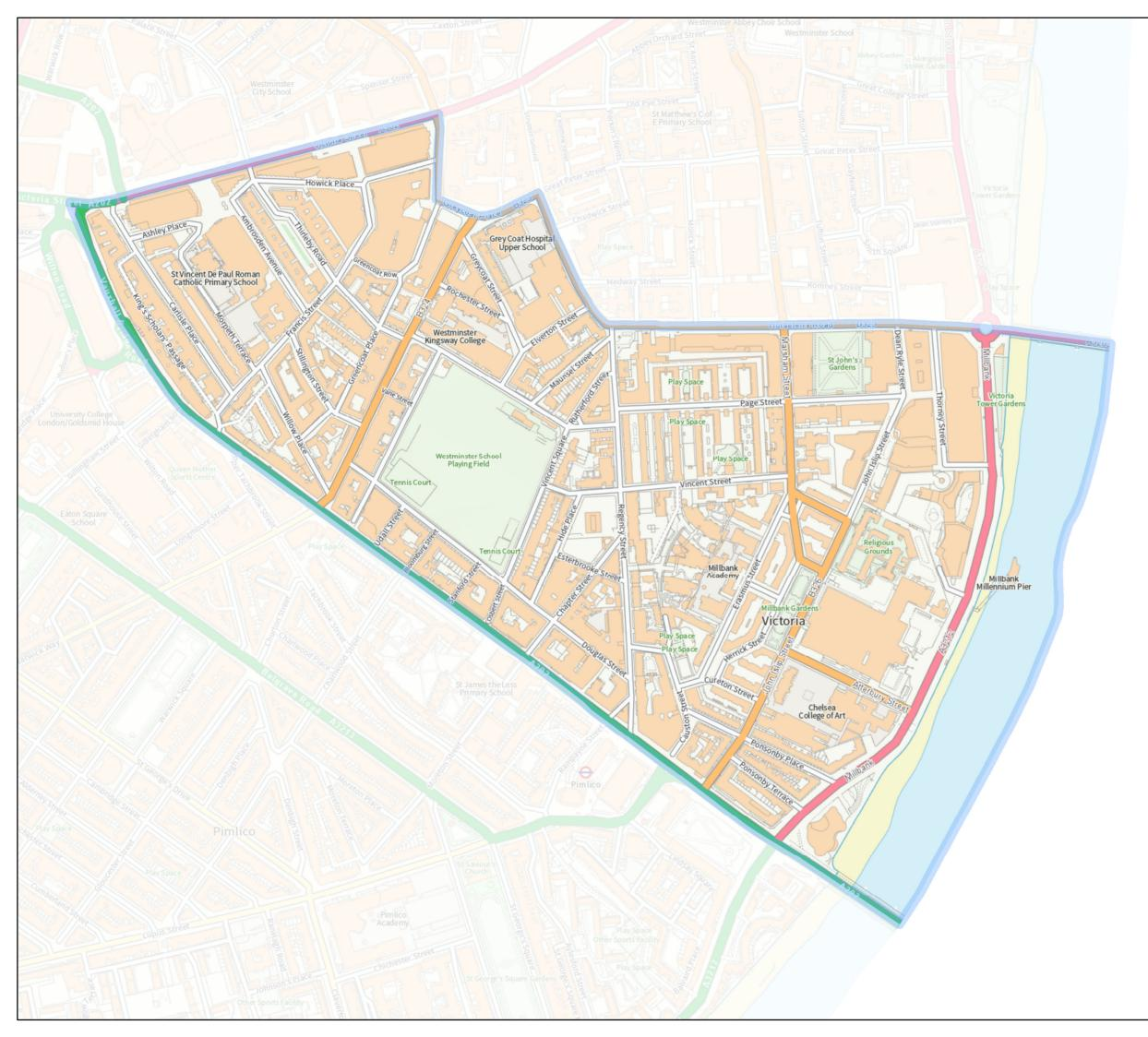
Ward Boundary effective from May 2022

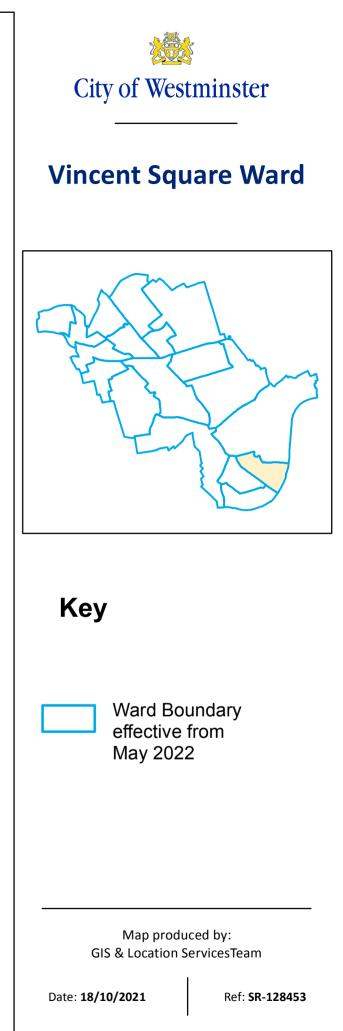




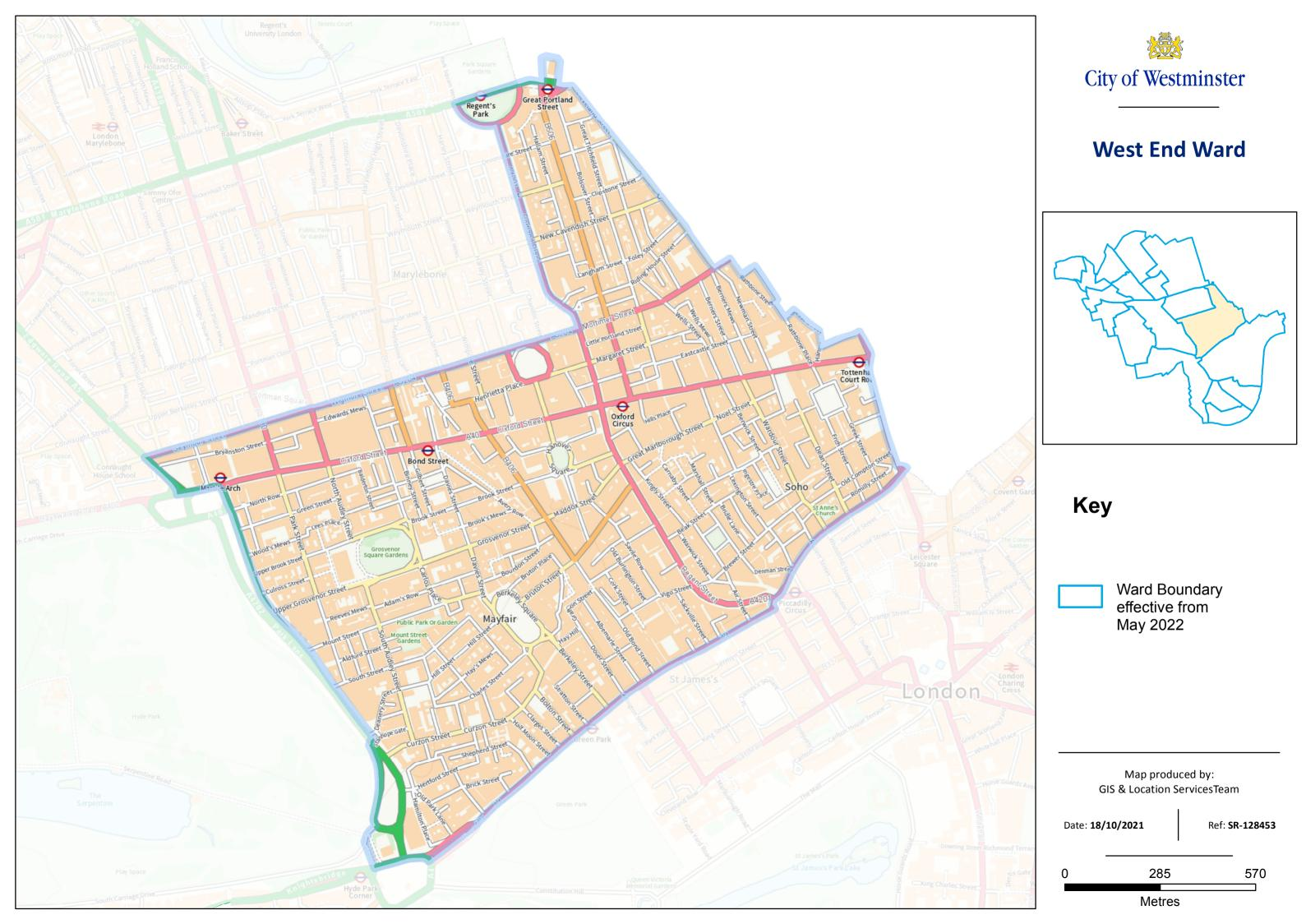


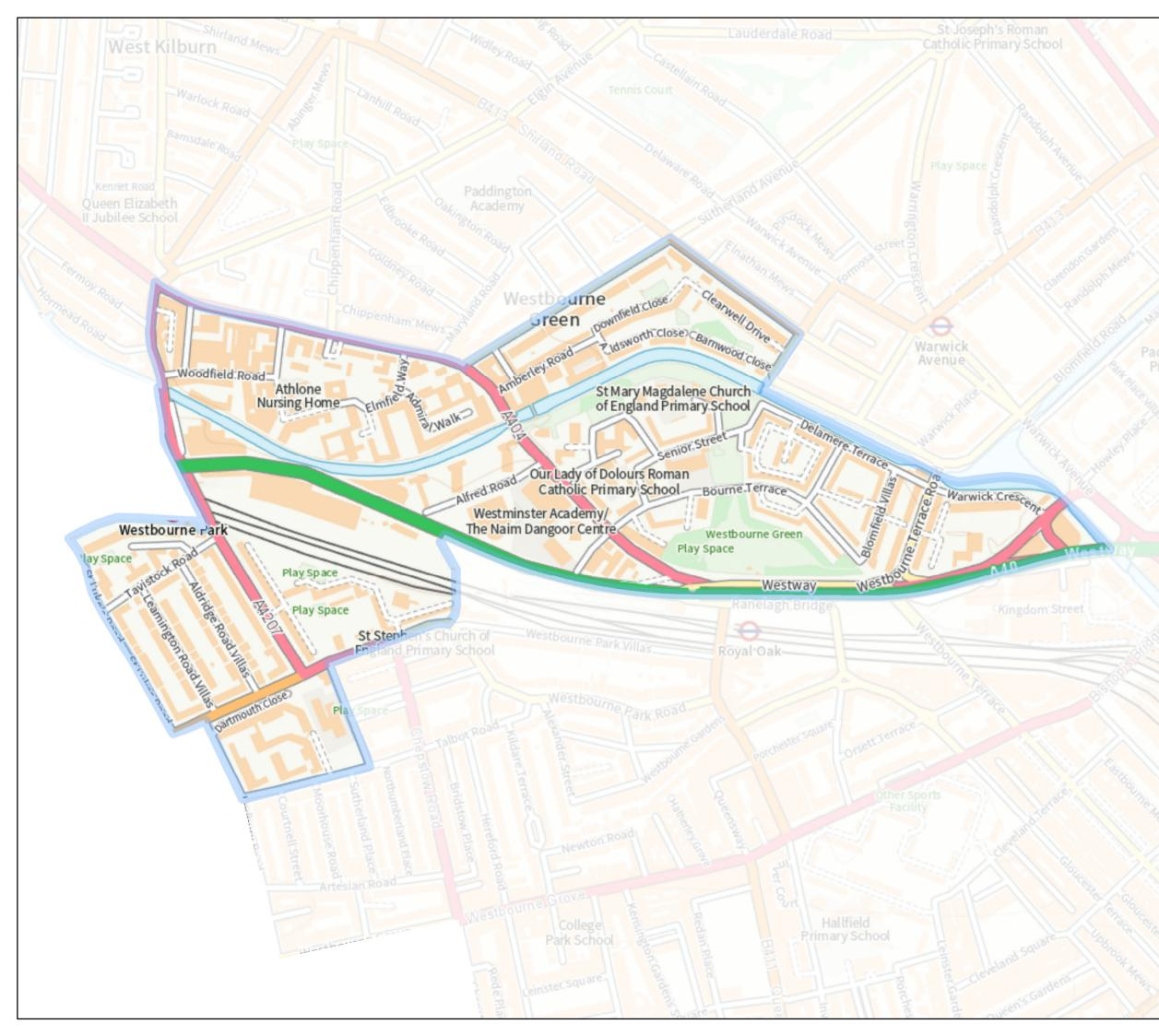






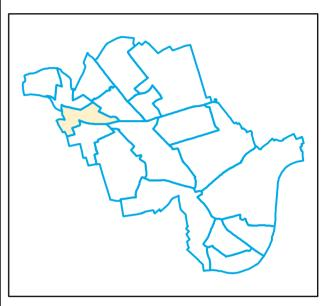
140	
Metres	







## Westbourne Ward



Key



Ward Boundary effective from May 2022

